From: Bruce Beyaert
Sent: Saturday, March 16, 2024 3:53 PM
To: BCDC PublicComment <publiccomment@bcdc.ca.gov>; Marie Gilmore
Cc: Klein, Adrienne@BCDC <adrienne.klein@bcdc.ca.gov>; Malan, Margie@BCDC
<margie.malan@bcdc.ca.gov>; Warren Wells
Subject: Enforcement Committee 3/27 Agenda Item 6 - City of San Rafael

Chair Gilmore and Members of Enforcement Committee,

TRAC, the Trails for Richmond Action Committee, applauds the Recommended Enforcement Decision for Enforcement Case ER2015.024.0 requiring the City of San Rafael to open the restroom and drinking fountain/water bottle filling station at the southern entry to Jean & John Starkweather Shoreline Park. These facilities have been closed to the public for far too long.

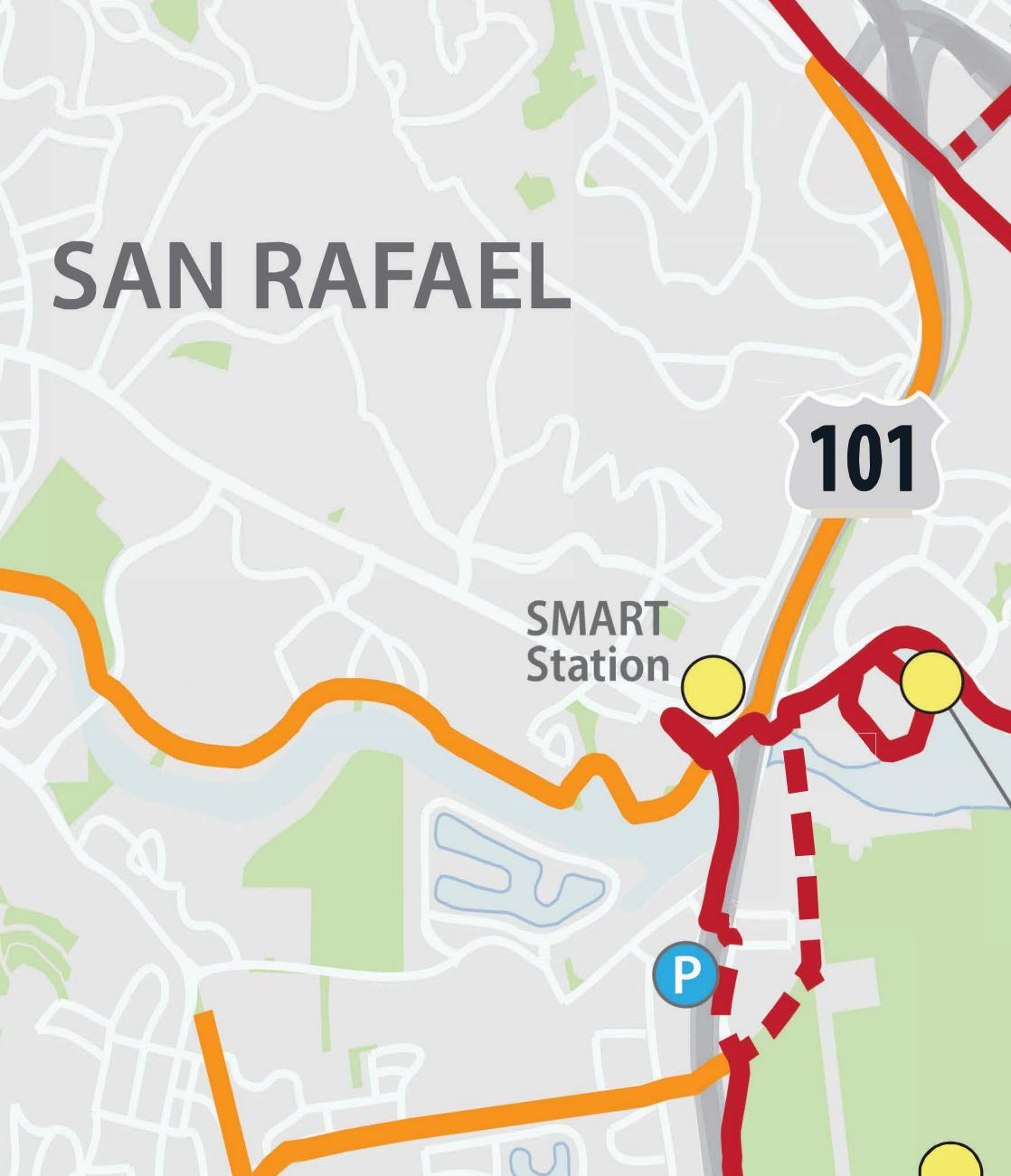
As illustrated by the attached map, the restroom and drinking water are very important for East Bay bicyclists and pedestrians reaching this park after riding and walking at least six miles to reach the park via the <u>Richmond-San Rafael Bridge Trail</u>, which is part of the regional San Francisco Bay Trail.

Bruce

Bruce Beyaert, TRAC Chair

http://www.pointrichmond.com/baytrail/ http://www.ci.richmond.ca.us/109/TRAC

RICHNOND-SAN RAFAEL BRIDGE TRAIL



0 1/4 1/2 3/4 1

Mile

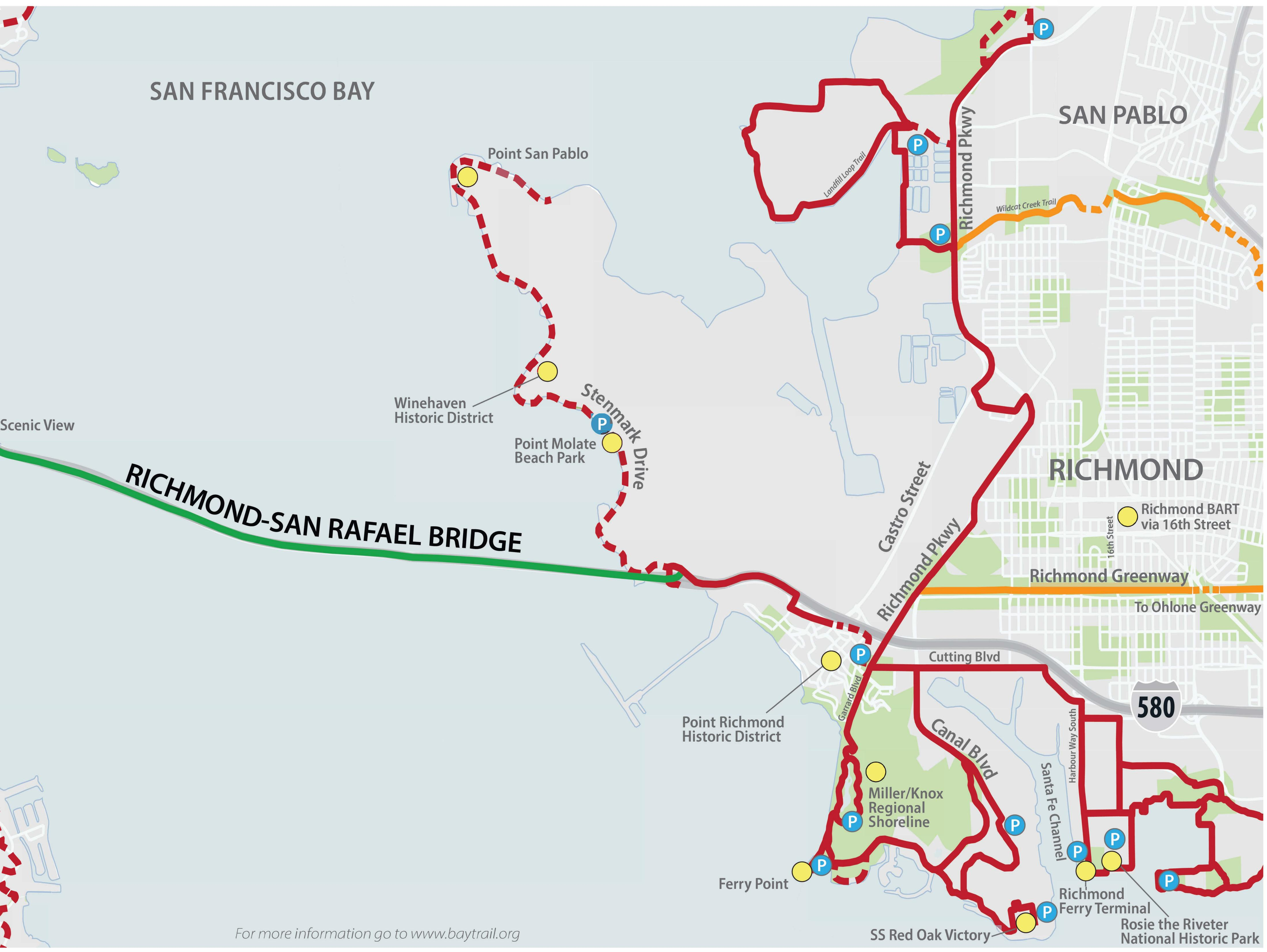
P

Larkspur Ferry Terminal

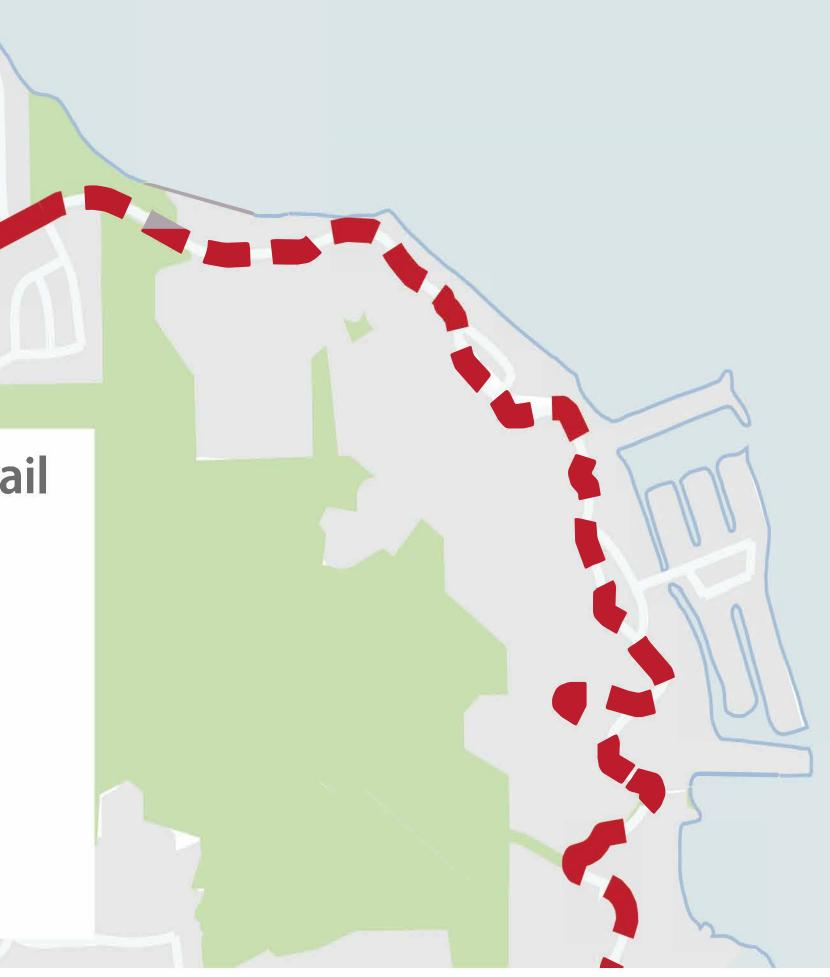
580

Corte Madera Marsh Ecological Reserve

	Richmond-San Rafael Bridge Trail
	Bay Trail Existing
	Bay Trail Planned
	Connecting Trail Existing
	Connecting Trail Planned
P	Parking
	Points of Interest







Scenic View



