BCDC LONG-RANGE PLANNING PROJECT UPDATE

ERIK BUEHMANN, PLANNING MANAGER JANUARY 19, 2023

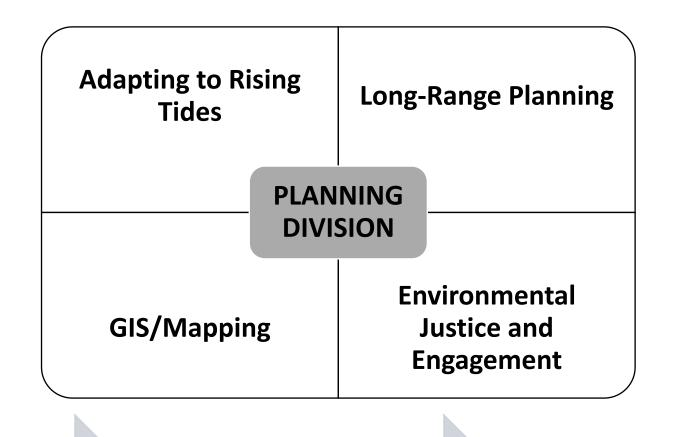


SAN FRANCISCO BAY PLAN AND SPECIAL AREA PLANS









Adapting to Rising Tides Regional Shoreline Adaptation Plan

Long-Range Planning

Bay Plan Amendments Regulatory Division Implement the McAteer-Petris Act and Bay Plan



LONG-RANGE PLANNING TEAM – WHO WE ARE



Erik Buehmann Planning Manager




Cody Aichele-Rothman Coastal Planner



Yuriko Jewett Waterfront Planner



Cory Mann Coastal Scientist



Maya McInerney Coastal Scientist



vacant Coastal Planner



HOW DO WE DECIDE TO AMEND THE PLANS?

NOAA Assessment and Strategy

Strategic Plan

Bay Adapt

Commission Direction

Applicant-Driven



AMENDMENTS CAN BE APPLICANT-DRIVEN OR DIRECTED BY THE COMMISSION







Bay Plan Amendments

- Fill for Habitat
- Environmental Justice and Equity

Special Area Plan Modifications

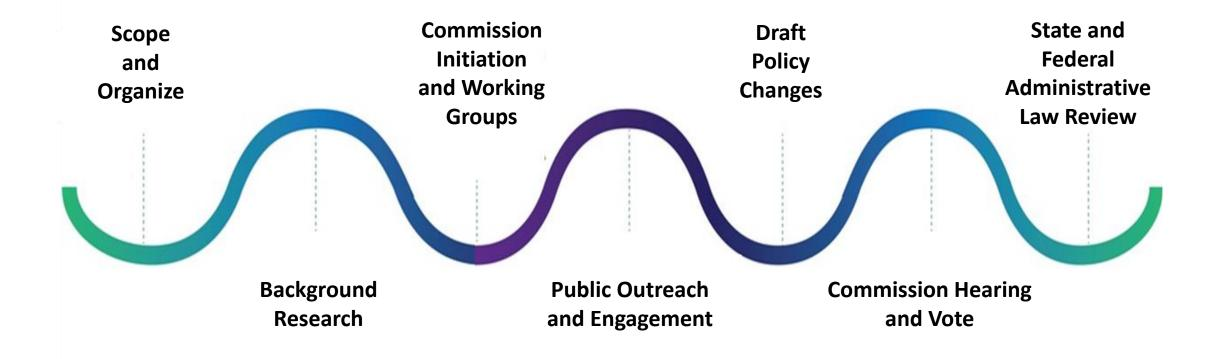
- Pier 9 The Klamath SFW Special Area Plan Amendment
- Cruise Ship Terminal SFW Special Area Plan Amendments

Priority Use Area Map Changes

- India Basin Priority Use Area BPA
- Howard Terminal Port Priority Use Area BPA

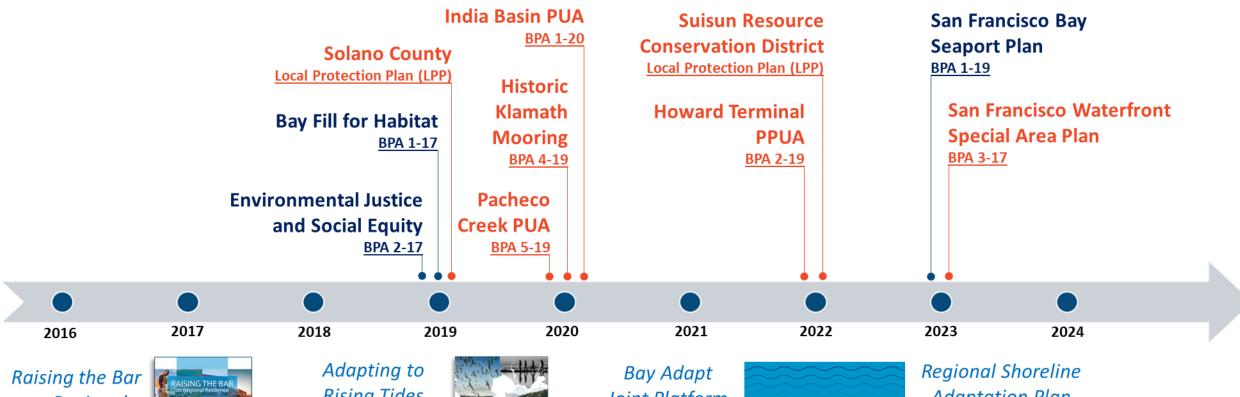


BAY PLAN AMENDMENT PROCESS





PLANNING AT BCDC



Raising the Ba on Regional Resilience (2016-2017)



Adapting to Rising Tides Bay Area Report (2016-2020)



Bay Adapt Joint Platform (2019-2021)



Regional Shoreline
Adaptation Plan
(in process)

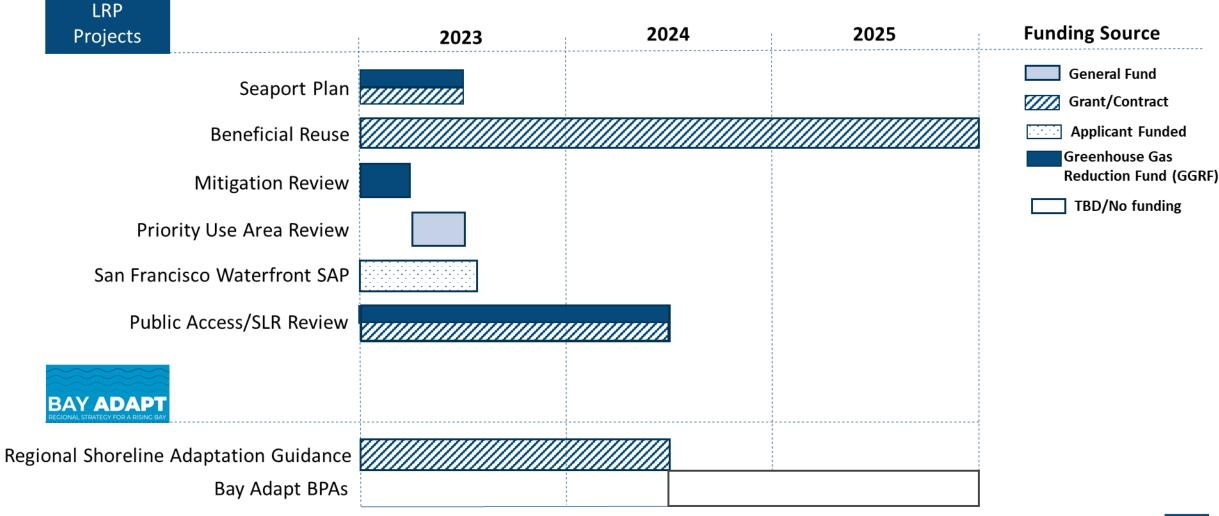
Commissioner SLR Workshops (2016-2017) Climate Change Policy Guidance (2019-2021)



Mitigation
Policy Guidance
(in process)



THE NEXT THREE YEARS...





SAN FRANCISCO BAY SEAPORT PLAN

Bay Plan Amendment 1-19

- BEGAN: 2019
- PROJECT LEAD: Cory Mann
- FUNDING: Some MTC funding, Greenhouse Gas Reduction Fund















MITIGATION POLICY REVIEW

Guidance and interactive training tool

- BEGAN: 2019
- PROJECT LEAD: Yuri Jewett
- FUNDING: Greenhouse Gas Reduction Fund

Collection

Mitigation at BCDC

A Guide to BCDC's habitat mitigation policies & how they've been applied

BC DC

Get started







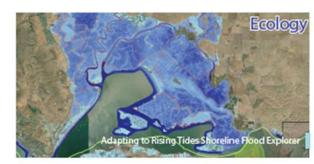
PLANNING IN THE SUISUN MARSH

Community engagement and prioritization process

- BEGAN: 2018
- PROJECT LEAD: Erik
 Buehmann, Yuri Jewett.
- FUNDING: NOAA,
 Greenhouse Gas Reduction

 Fund













BENEFICIAL REUSE OF SEDIMENT PROJECT

- BEGAN: 2022
- PROJECT LEAD: Maya
 McInerney, Brenda Goeden
- FUNDING: Environmental Protection Agency, Ocean Protection Council




- Engage stakeholders to develop a Beneficial Reuse strategy and roadmap.
- Explore amendments to the Bay Plan
- Prepare a Financing Strategy to support beneficial reuse



SAN FRANCISCO WATERFRONT SPECIAL AREA PLAN

Bay Plan Amendment 3-17

- BEGAN: 2017
- PROJECT LEAD: Yuri Jewett
- FUNDING: Contract with the Port of San Francisco









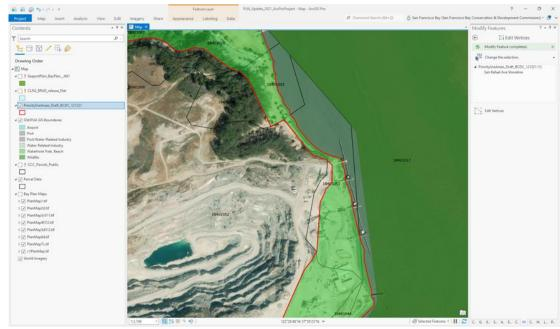
PRIORITY USE AREA REVIEW

Update of Resolution 16

- BEGAN: 2021
- PROJECT LEAD: Todd Hallenbeck/Yuri Jewett

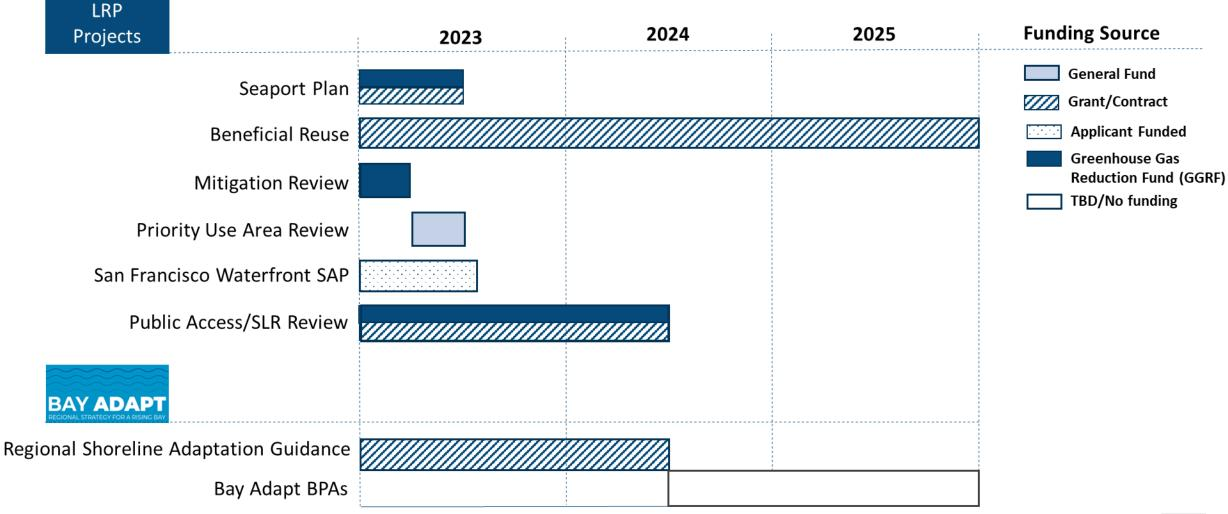








LONG-RANGE PLANNING PROJECTS





ONGOING WORK

Regulatory Support Oil Spill Response **Policy Training CEQA Review**



BCDC LONG-RANGE PLANNING

erik.buehmann@bcdc.ca.gov

https://www.bcdc.ca.gov/planning/

