



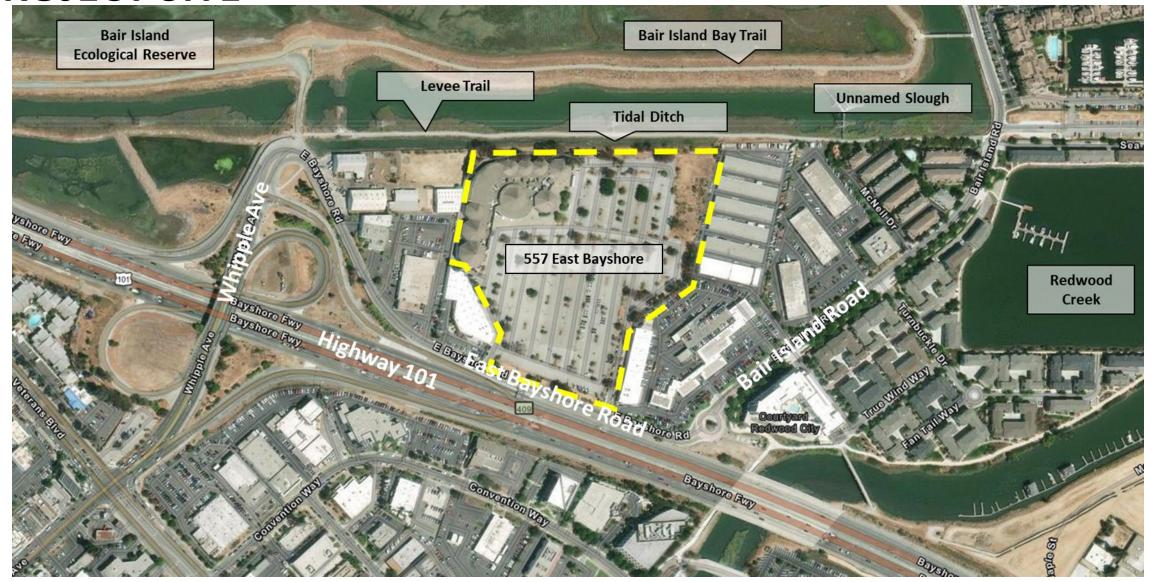
# **557 EAST BAYSHORE MIXED-USE PROJECT**

BCDC Permit Application No. 2023.004.00 June 1, 2023





# **PROJECT SITE**

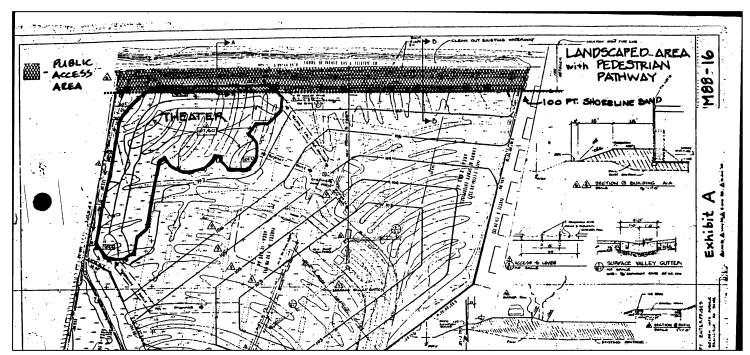




June 1, 2023 3

# **PERMIT HISTORY**









June 1, 2023



### PROPOSED PROJECT



- Demolition and regrading
- 71,380 SF public access area
- 418 SF footprint for residential building


- 25,144 SF residential landscape buffer
- 7,341 SF parking lots and rights-of-way



# **PUBLIC ACCESS**

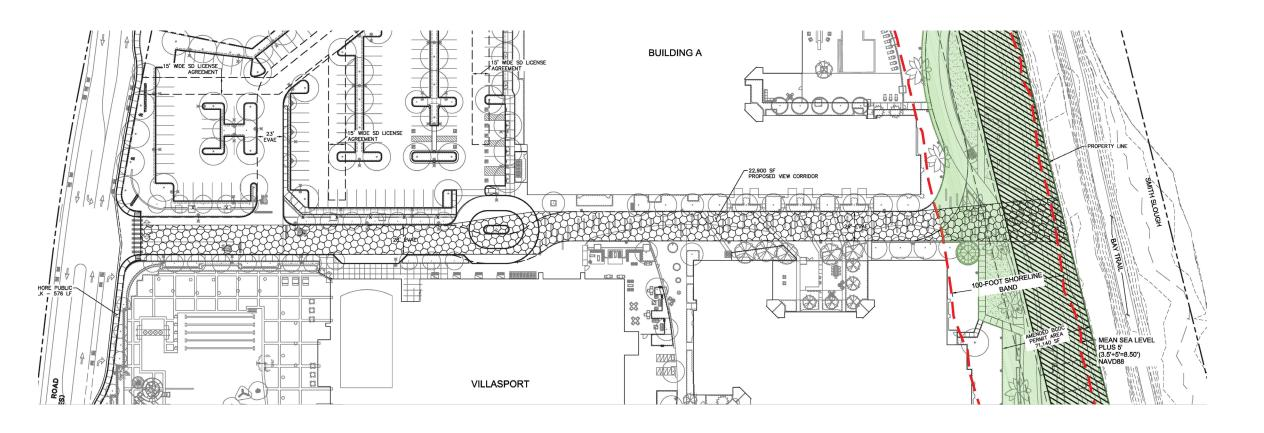
Public Access Category	Area
Existing Dedicated Public	41,000 sf
Access in Shoreline Band to be	0.94 ac
improved	
New Dedicated Public Access	30,380 sf
in Shoreline Band	0.70 ac
New Dedicated Public Access	4,418 sf
Outside of Shoreline Band	0.11 ac
Total Dedicated Public Access	75,798 sf
	1.74 ac







## **VISUAL ACCESS**







June 1, 2023 7

## **SEA LEVEL RISE**



# **ENVIRONMENTAL JUSTICE**





### **BAY PLAN POLICY AREAS**

- Public Access
- Appearance, Design, and Scenic Views
- Climate Change
- Environmental Justice and Social Equity



June 1, 2023 10

### STAFF RECOMMENDATION

Approve BCDC Permit Application No. 2023.004.00 with conditions:

- Dedicate a total of 75,798 square feet of public access, including 34,798 square feet of new public access
- Provide future connections to neighboring public access
- Ensure the central access corridor between East Bayshore Road to the shoreline is available to the public
- Provide 7 public shore parking spaces, including an ADA accessible space
- Maintain a 26-foot-wide view corridor through the center of the site
- Prepare a sea level rise adaptation plan



June 1, 2023

# **THANK YOU**



katharine.pan@bcdc.ca.gov



www.bcdc.ca.gov

